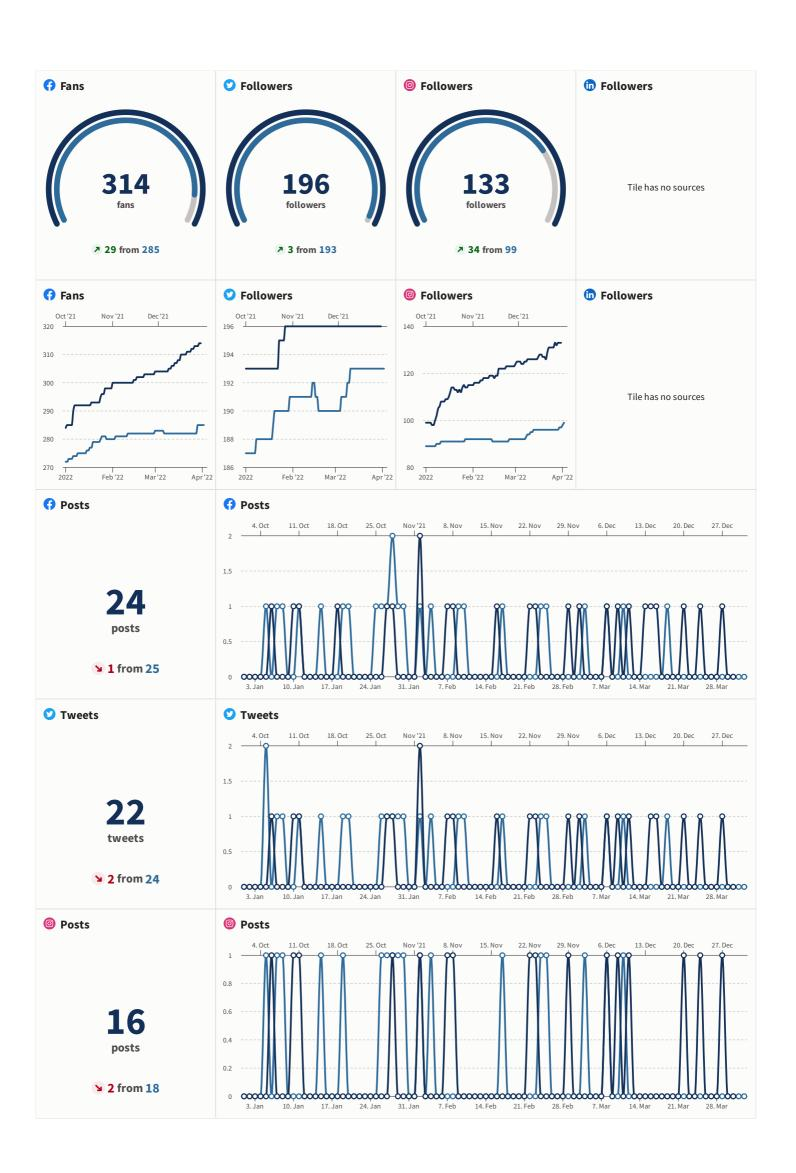
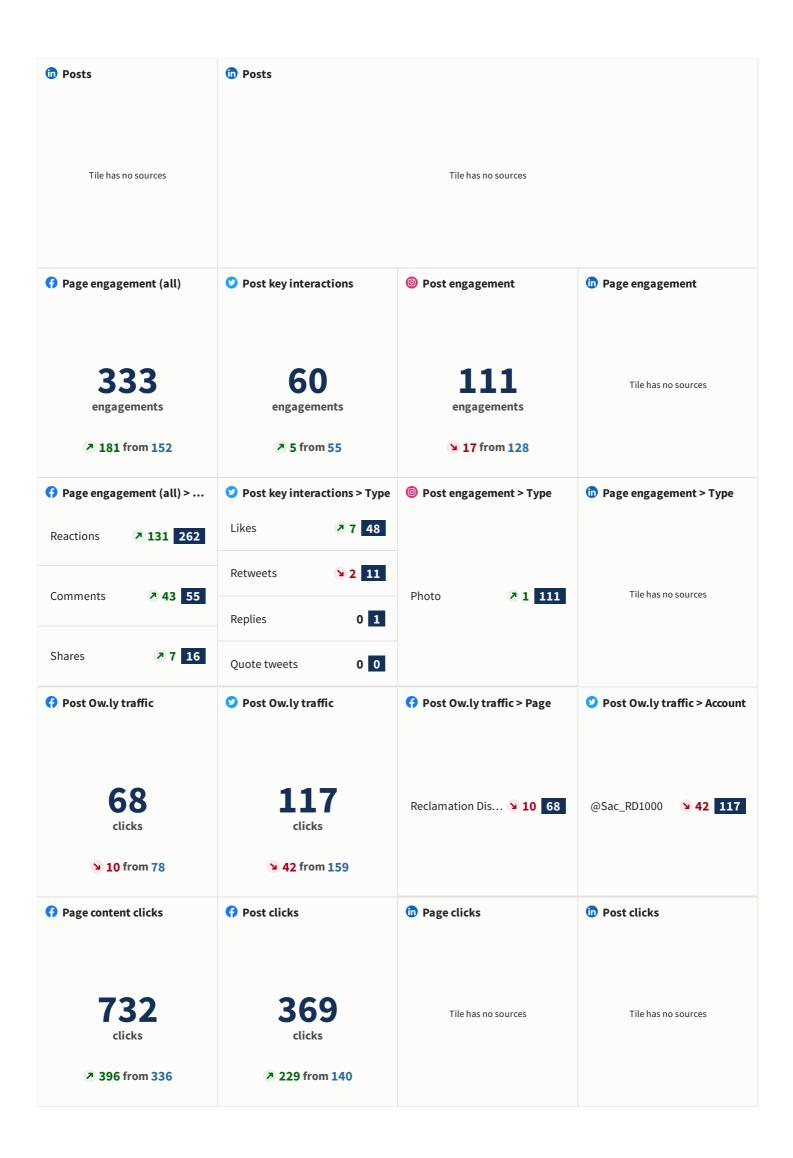
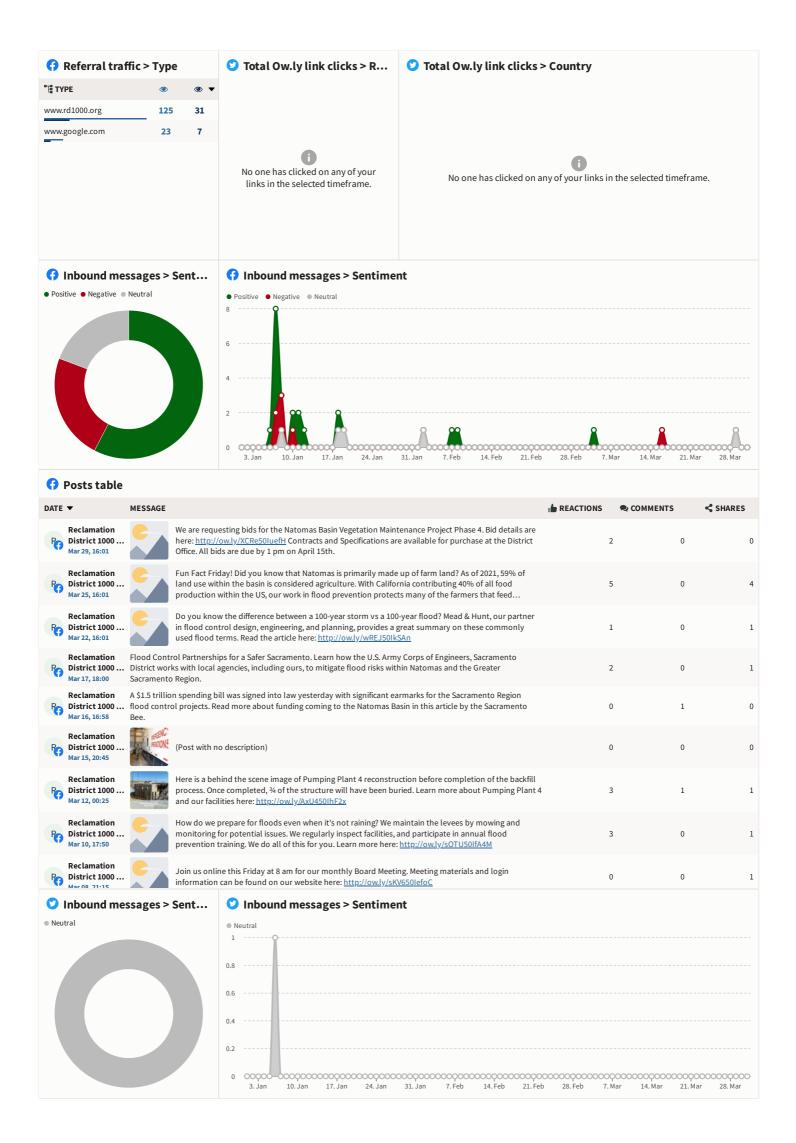


Mixed overview 2022 Quarter 1

Comparison between Jan 01 - Mar 31, 2022 and Oct 01 - Dec 31, 2021



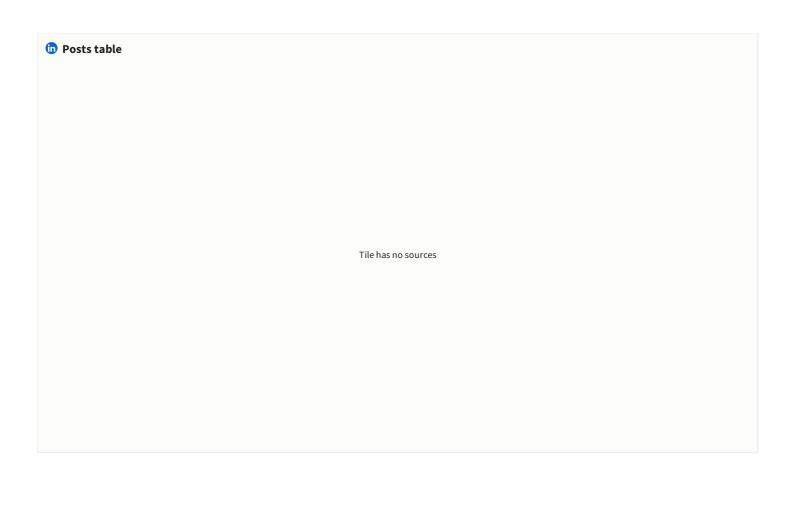




▼ Tweets table													
DATE	MESSAGE			≓ RET	ℯ՚ QUO		LIKES « REPL	@	D IMPR	ENG ▼	% ENG		
@Sac_RD1000 Jan 06, 20:54		@TheCityofS	ere joined by @SacCountyCA, the ac, and Forensic Clean at Sopnip Road & d recently for a joint community clean u.		1	0	6	1	1,008	57	5.65%		
@Sac_RD1000 Feb 02, 22:34		construction	wing this awesome time lapse video of work at Plant 4, the District's most mping plant. This pumping plant		1	0	5	0	726	34	4.68%		
@Sac_RD1000 Mar 25, 16:01	TAMAN DA	farm land? A	v that Natomas is primarily made up of s of 2021,59% of land use within the basir l agriculture. With California contributing.		1	0	11	0	916	22	2.4%		
@Sac_RD1000 Mar 12, 00:25		reconstruction	ind the scene image of Pumping Plant 4 on before completion of the backfill e completed, ¾ of the structure will hav		1	0	4	0	613	16	2.61%		
@Sac_RD1000 Mar 29, 16:01	REQUEST FOR BIDS	Vegetation M	esting bids for the Natomas Basin aintenance Project Phase 4. Bid details an <u>ow.ly/2Y2A50IuefJ</u> Contracts and	e	1	0	1	0	576	12	2.08%		
@Sac_RD1000 Mar 17, 18:00	@USACESac	ramento worl	os for a Safer Sacramento. Learn how the ks with local agencies, including ours, to Natomas and the Greater Sacramento		1	0	2	0	439	11	2.51%		
@Sac_RD1000 Feb 22, 22:44	Committee General Papers Connecting Starting & Information Standard Committee Standard Committee Committee Committee Standard Committee	tomorrow at	den Highway residents to join us 6pm for a virtual meeting to discuss an oject that may impact your property. Fo.		0	0	2	0	30	10	33.33%		
@Sac_RD1000 Feb 02, 00:15		Chilton! We'r	me our newest team member, John re excited to have him join the RD1000 cre and serving the Natomas Community	w	2	0	2	0	572	10	1.75%		
@Sac_RD1000 Feb 16, 18:54			mping Plant 4, part of the Natomas Levee ad more about Plant 4 here: https://www.		0	0	2	0	188	9	4.79%		
inbound me	essages >	Sent	Inbound messages > Ser	ntiment									
◆ Positive ◆ Neutral			• Positive • Neutral 5										

⑤ Inbound messages > Sent... ⑤ Positive ® Neutral Positive ® Neutral Output 3. Jan 10. Jan 17. Jan 24. Jan 31. Jan 7. Feb 14. Feb 21. Feb 28. Feb 7. Mar 14. Mar 21. Mar 28. Mar ⑥ Posts table

DATE	MESSAGE		♥ LIKES ▼	∞ COMMENTS
reclamationdis trict_1000 Jan 06, 20:54		Our crews were joined by Sacramento County, the City of Sacramento, and Forensic Clean at Sopnip Road & Del Paso Road recently for a joint community clean up effort and removed 80,000 lbs of debris. Check out these before and after photos from their efforts.	23	7
reclamationdis trict_1000 Feb 02, 00:15		Please welcome our newest team member, John Chilton! We're excited to have him join the RD1000 crew in protecting and serving the Natomas Community. #Natomas #FloodReady	7	0
reclamationdis trict_1000 Jan 10, 19:05		Plant 4, our most northern pumping plant, is being demolished and rebuilt as part of the Natomas Levee Improvement Plan. This will have a significant impact on the northern end of the District. With Plant 4 inoperable during flood season, Plant 6, Plant 8 and Plant 1B will receive all the drainage water that Plant 4 would normally discharge.	7	1
reclamationdis trict_1000 Mar 25, 16:01	ENWARD S	Fun Fact Friday! Did you know that Natomas is primarily made up of farm land? As of 2021, 59% of land use within the basin is considered agriculture. With California contributing 40% of all food production within the US, our work in flood prevention protects many of the farmers that feed America.	7	1
reclamationdis trict_1000 Mar 01, 21:15		Plant 4 reconstruction in Sutter County has resumed with completion expected later this year. This project is part of the Natomas Levee Improvement Project. Learn more about levee improvements on our website. #Natomas #Levees #Reclamation	6	0
reclamationdis trict_1000 Mar 22, 16:01	MDAD (LIOSED)	Do you know the difference between a 100-year storm vs a 100-year flood? Mead and Hunt, our partner in flood control design, engineering, and planning, provides a great summary on these commonly used flood terms. Read the article here on Mead & Hunt's website.	6	0
reclamationdis trict_1000 Mar 12, 00:25		Here is a behind the scene image of Pumping Plant 4 reconstruction before completion of the backfill process. Once completed, ¾ of the structure will have been buried. Learn more about Pumping Plant 4 and our facilities on our website.	5	0
reclamationdis trict_1000 Mar 29, 16:01	REQUEST FOR BIDS	We are requesting bids for the Natomas Basin Vegetation Maintenance Project Phase 4. Bid details are on our website as well as contracts and specifications are available for purchase at the District Office. All bids are due by 1 pm on April 15th.	5	0
reclamationdis	We Worry About Fund Protection 24/7 in You Don't Have To	How do we prepare for floods even when it's not raining? We maintain the levees by mowing and monitoring for potential issues. We regularly inspect facilities, and participate in annual flood prevention training. We do all of this for your Learn.	5	1



Sources



